Hidden in Plain Sight: The Civil War Memorial

Rae Shropshire | Preservation Institute Nantucket




History of the Memorial

- Erected in 1874
- Commemorates the Union Soldiers & Sailors who fell during the Civil War
- Located at the intersection of Main, Gardner, and Milk Street at the old center of town
- Grocery, Town
 Building with court
 room, and Liberty
 Pole



 339 Soldiers and Sailors from Nantucket enlisted in the war, with only 26 names on the memorial







Previous Research

- 1980
- "Civil War Memorial and Monument Square." by David E. Sands
- Basic history of the memorial and architectural analysis of historic landscape

IVIL WAR MEMORIAL
AND
MONUMENT SOUARE



ARC 5800 PIEN 1980

"One hundred years ago our ancestors rounded Cape Horn in the greatest of gales, and in our time, if we cannot navigate a horseless carriage around a stationary object in a flat calm, we should not be allowed to drive it in the first place."

Mary Starbuck (early 1900)

Traffic Issues at the Memorial

 "The Civil War Memorial and **Monument Square in** which is stands presents a space that works well for pedestrians and cyclists- a space to which automobiles must accommodate themselves..." (Sands, 1980, page 2)




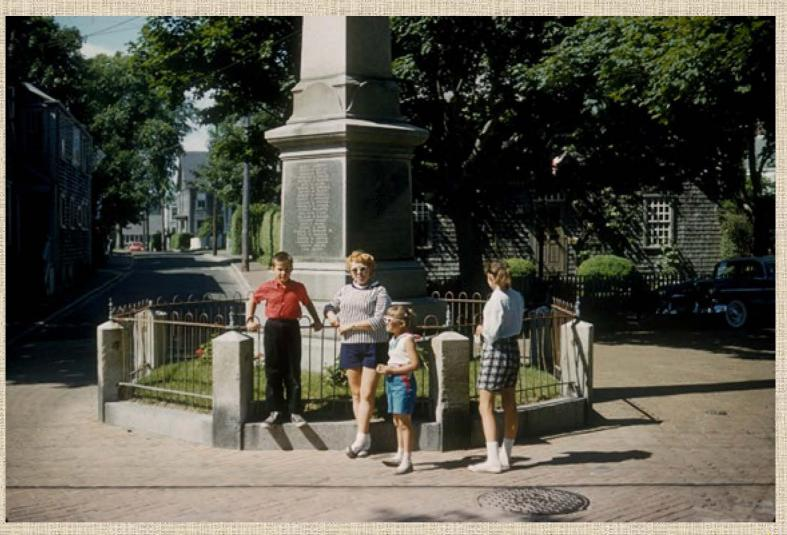
Change in Access





1890 1900





1910, 20.

July 1959

Narrative Gaps & Opportunity

- Expanding the narrative to soldiers that lived, therefore left off the Memorial
- Twenty African-American Union Soldiers listed their homes as Nantucket
- No commemoration in Nantucket thus far



Group portrait of veterans of the Civil War, taken at the side of the Atheneum on Federal Street. 1890s.

Project Objectives

- Examining current issues in accessing the Civil War memorial and its narratives safely
- Expanding the memorial's narrative



Postcard image of houses near the Civil War monument at Monument Square. 1890-1900.

Expanding the Narrative: Hiram Reed

- Enslaved in Missouri and working a Mississippi River Steamboat when it was seized by the Union Army
- Enlisted in the
 Massachusetts 5th
 Cavalry Regiment in
 March 1864 to return to
 the south and fight for
 equality



"As tough as Witchet."

Civil War Memoranda

Deed of Petanumission Thound Thomas & Incart; of the Kily and beating of St Venis Stille of Misseure, has been taking weter part with the comment of the United States in the present commelioning mechanic against the Covernment of the Les theyer . T. John Charles Avenant, dage Samuel Commanding the Hestern Lopart went of the long of the United States, by withouty of lane; and the pines costed in me, as such to as meding General, Sular Himm Rud bestifes held to service as laker by and Thomas No. Quart, to le FREE, and person descharged from the lands of weithich groung here full right wastweethoody to form in sand water white can before a series as a him way som proper, without ung montestility shotices to and Thomas & Incod or anyone to chave by through to under himse . Int this Deed of Manumission Little reported and trutted by all present and on all bourses of the to the full and complete In technicary whereof their let as done at Head Quarter of the Writen A quartical of the ching of the United States, in the ledy of the Souris, State ofellistouri, on this tivelfth day of September, A. B. Eighteen Nundred and Sixty Car, as accordinged by the Departmental had bente affect by M. Remont mojsen Gomeny

Photo by Universal Photo Shop

The Enrollment of the Reserve Militia in District No. 44, Made by Captain Oliver Cushman, Dated Nantucket, March 15, 1865, has the name of this same Hiram Reed listed as a Nantucket member of the Reserve. (The Original of both the letter and Deed of Manumission are on file in the Historical Museum.)

- Married Isabella
 Draper following
 the war and lived
 on Pleasant Street
- Elected a charter member of the Nantucket Post of the Grand Army of the Republic



	R. 5 Cav. (00'4.) Mass.
	Hiram W. Reed
	, Co. J., 5 Reg't Mass. Cav. (Col'd.)
南	Appears on
	Company Descriptive Book
	of the organization named above. DESCRIPTION.
	Age 25 years; height 5 feet 5 inches.
	Complexion Beown.
	Eyes Black ; hair Black.
	Where born &4. Louis Mbs.
	Occupation Farmer. ENLISTMENT.
	When May, 7", 186 .
	Where Nantucket.
	By whom J. Mitchal ; term 3 y'rs.
	Remarks:
	9
	#
	- Aires and a second
	H. G. Thomas
111	

- Commemorated
 on the
 Washington D.C
 African American
 Civil War
 Memorial
- Opportunity for his and other stories to be told using the memorial



How do we fix the current issues in accessing the monument?

How do we expand the Memorial's narrative?






Moving the Memorial

- Current location -> Land Bank
- Keeps
 Memorial in
 Monument
 Square
 while
 eliminating
 traffic block



- Historic precedent for moving landmarks in Monument Square
- Grocery, Town
 Building, and
 Liberty Pole no
 longer located in
 Monument Square





- Room for the Memorial, Interpretive
 Signage, and pedestrian activities
- Allows the public to have full access to the Memorial and its narratives

Monument Park



On the day of arrival, a special town meeting authorized county commissioners "to procure and set off land where it will be placed." One suggestion was to remove the two-story "South School House" from its site on Orange Street and replace it with a "Monument Park." The schoolhouse, built in the 1850s, was thought by many "a prodigious elephant," too large for its purpose, inefficient, unsafe, unsightly and costly to maintain. A smaller school would be sufficient and town offices better placed closer to the town's center. The site's advantage for a monument was "a fine seaview from the verge of the bank," making it visible to anyone entering the harbor. But this site was soon rejected. The schoolhouse may have been an "elephant," but it was still a useful elephant. Its removal would require building another schoolhouse that might cost more than retaining the old one. The South School House was saved and remained on Orange Street until 1931.

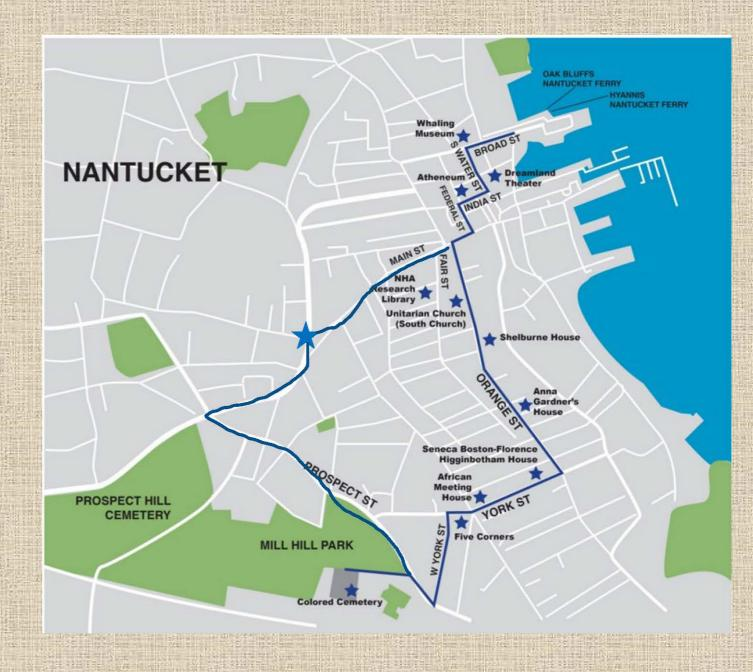
Signage

- Simple signage and historic photos
- Inscriptions in one place for easy reading
- QR code connecting
 Memorial to Nantucket
 Black Heritage Trail
- Opportunity to add left off Veteran names + Narratives



Nantucket Black Heritage Trail

- Full color photos on pamphlet with longer narratives
- Connects the Memorial to the island's Black History
- Potential to expand the Heritage Trail and its narratives past the main Town



Park Proposal

- Move Memorial to Land Bank area
- Use signage
 cohesive to the
 Nantucket Black
 Heritage Trail
- Retain foliage, bike rack, and benches
- Mark historic location with a simple brick outline



Next Steps

- Nantucket Land Bank
- American Legion
- Nantucket
 Historical
 Association
- African American
 Meeting House









Significance

- Brings back public access to the Civil War Memorial
- Alleviates a historic traffic issue at the intersection
- Expands Black History on Nantucket



References

- Karttunen, Frances. "Unsung Heroes of the Civil War." Yesterdays Island, Todays Nantucket, May 28, 2015. https://yesterdaysisland.com/unsung-heroes-of-the-civil-war0520151234/
- Morral, Frank, and Barbara White. Hidden History of Nantucket. Arcadia Publishing Inc, 2015.
- Photos Curtesy of the Nantucket Historical Association